

Application Ref. No. 22/00266/OUT

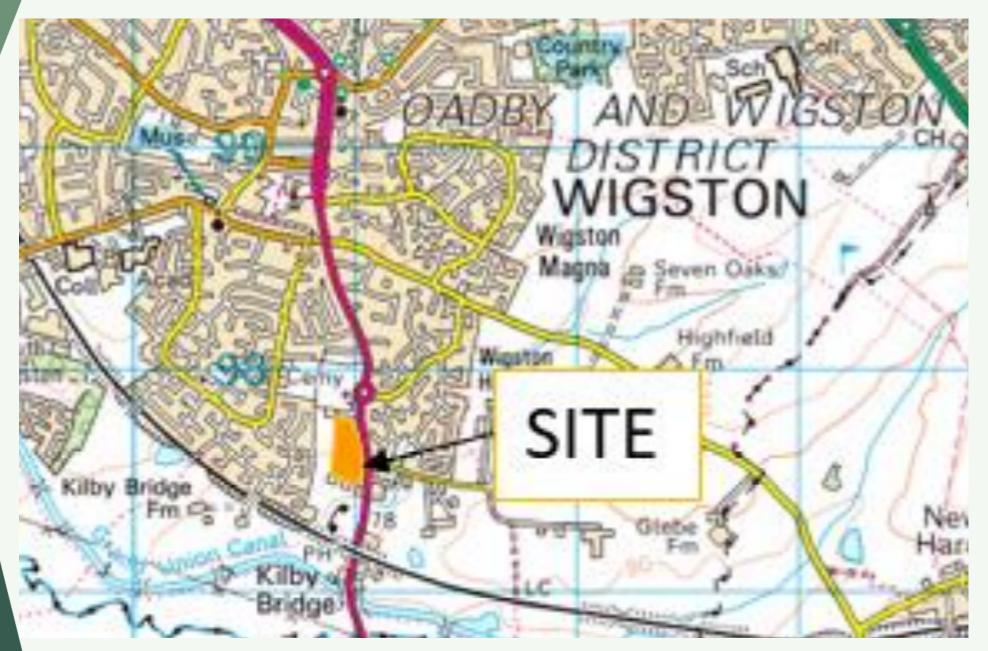
Land East Of South Leicester Rugby Club Welford Road Wigston

Outline planning application for residential development of up to 87 dwellings, with public open space, drainage, and landscape infrastructure with all matters other than access reserved

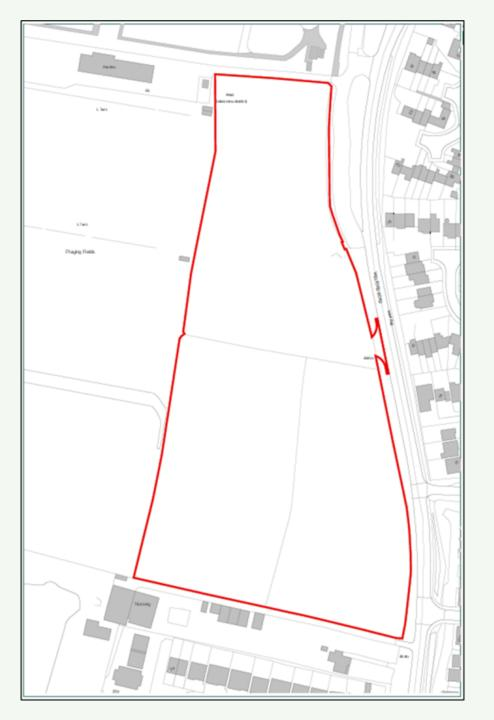
Oadby & | Our borough - Wigston | the place to be



Site Location



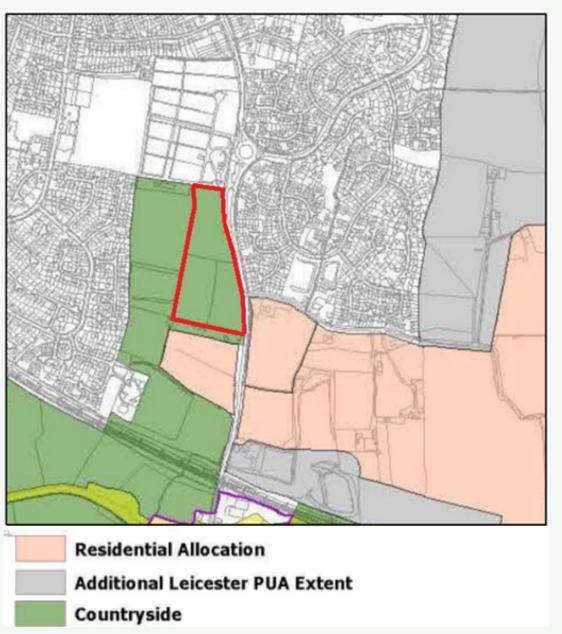




Red Line Plan



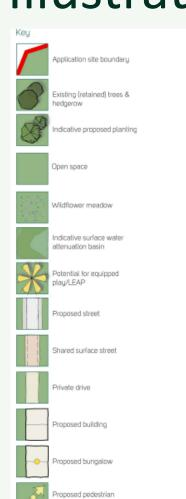
Site Allocations Map







Illustrative Masterplan



Land Budget

- Gross Site Area 3.28ha / 8.10ec - Gross Residential Area 2.36ha / 5.85ec - Residental Net Area 2.19ha / 5.43ac - Open Space 0.92ha / 2.25ac

Indicative Capacity

- Up to 87 dwellings



Application site boundary Existing (retained) trees & hedgerow Indicative proposed planting Open space Wildflower meadow Indicative surface water attenuation basin Potential for equipped play/LEAP Proposed street Shared surface street Private drive Proposed building Proposed bungalow Proposed pedestrian

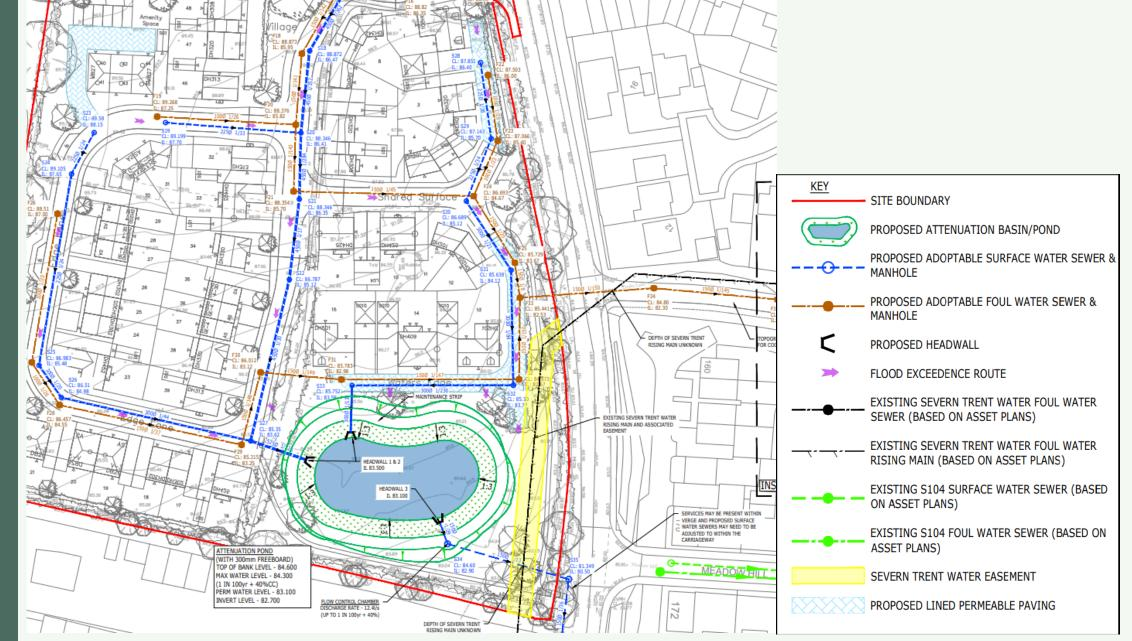
North of the site



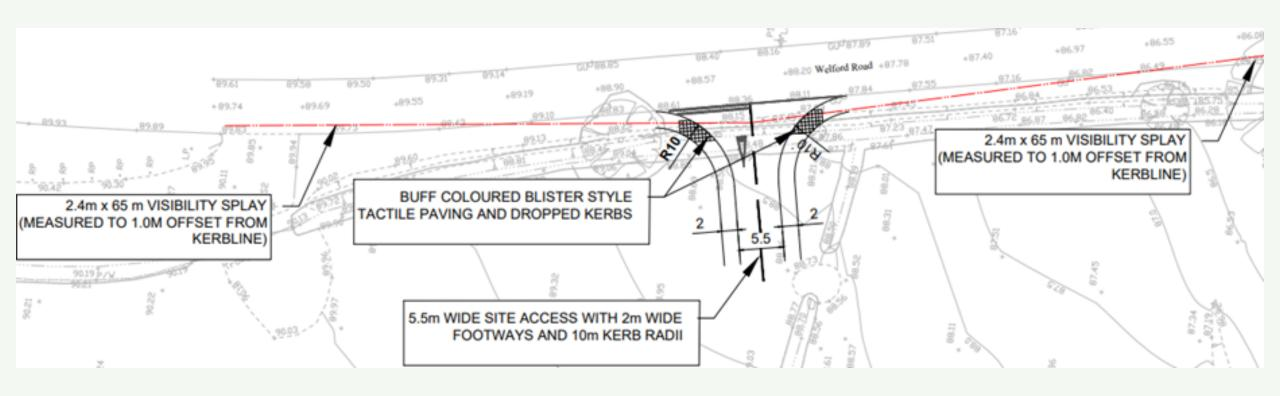




Site Drainage



Proposed Access







South of the site



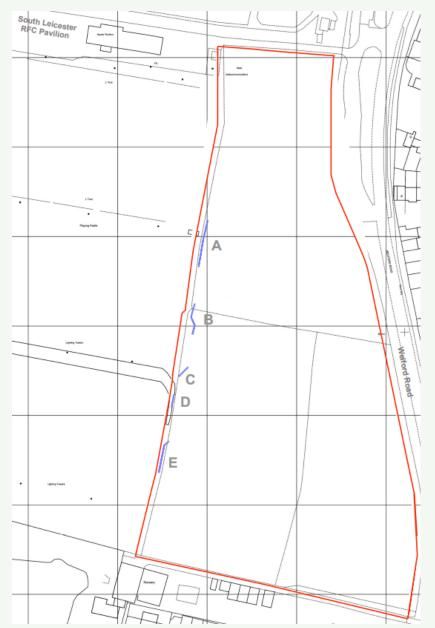
Ball Strike Fencing

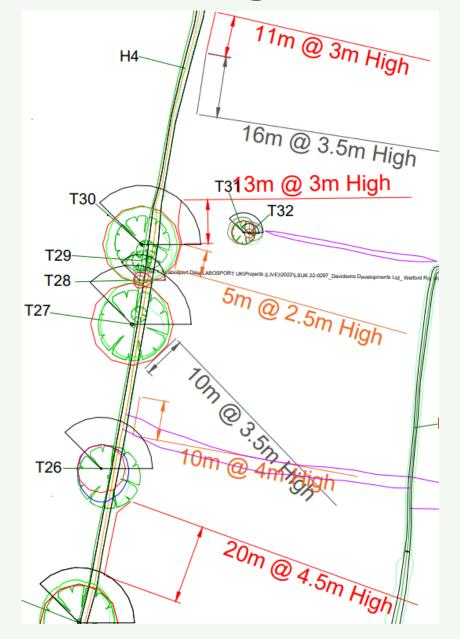






Ball Strike Fencing Locations







Ball Strike Fencing Elevations

